SURFEX/SODA activities at ZAMG

Stefan Schneider, Jasmin Vural

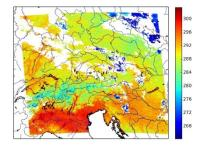
LACE data assimilation working days 2020 14.-16.9.2020 "Vienna"





time

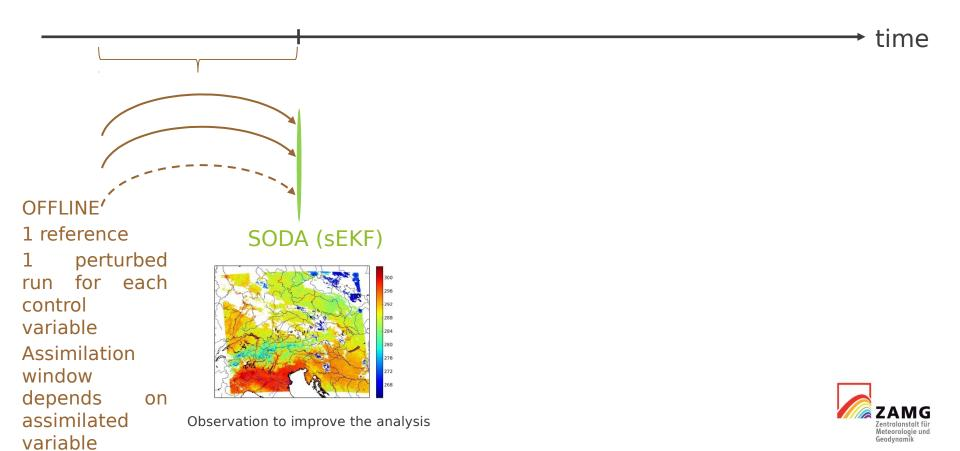
SODA (sEKF)

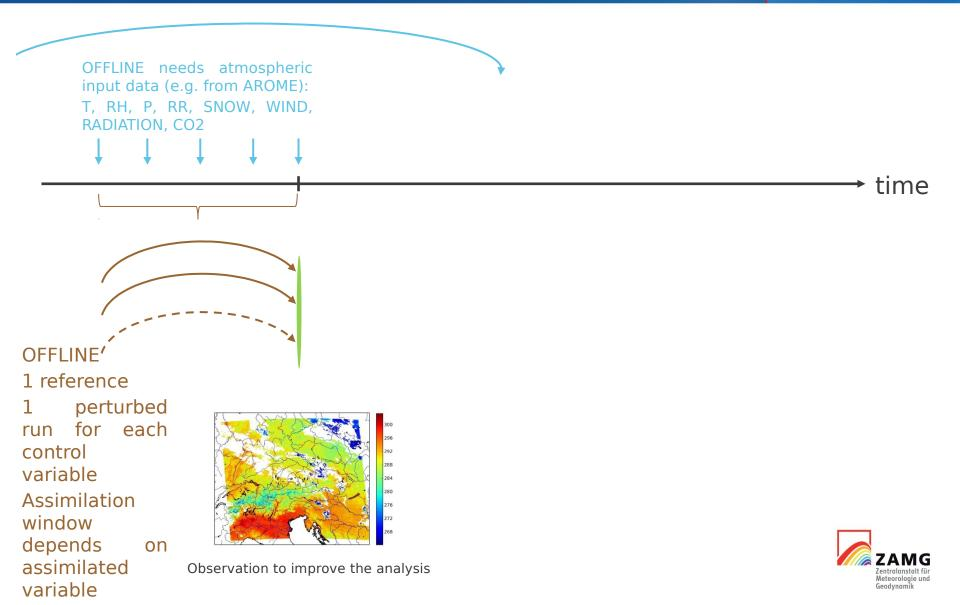


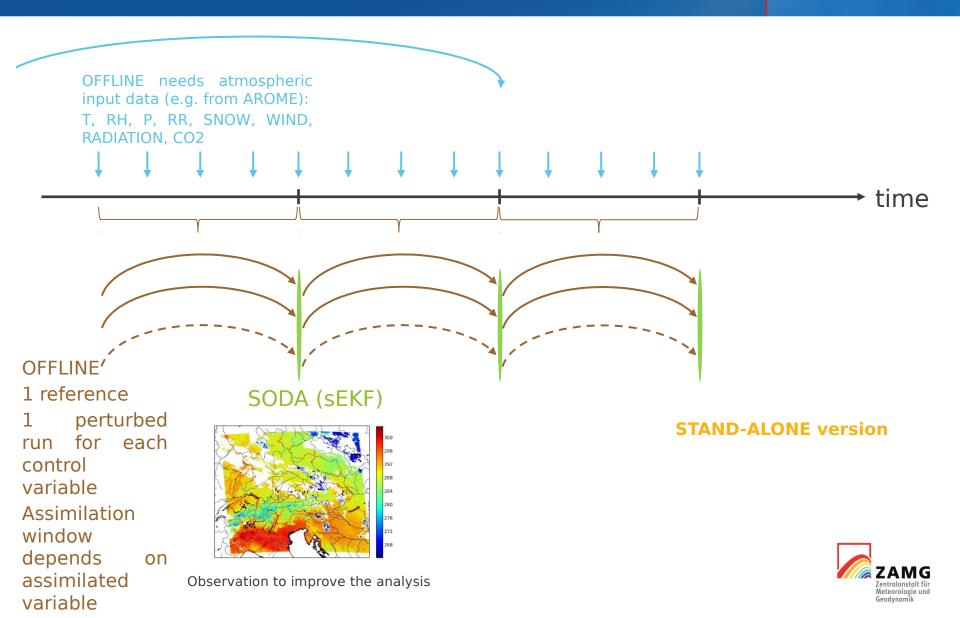
Observation to improve the analysis



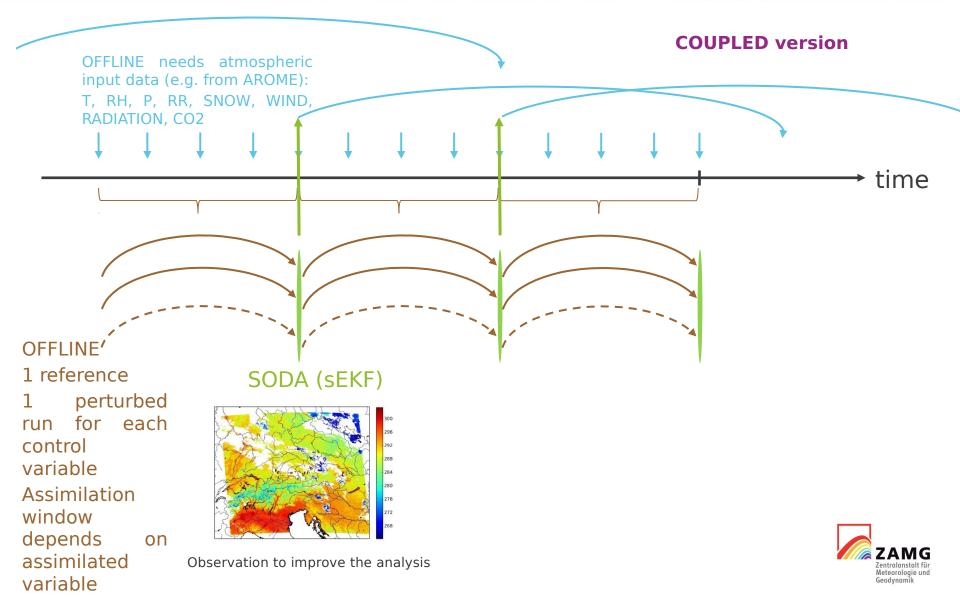


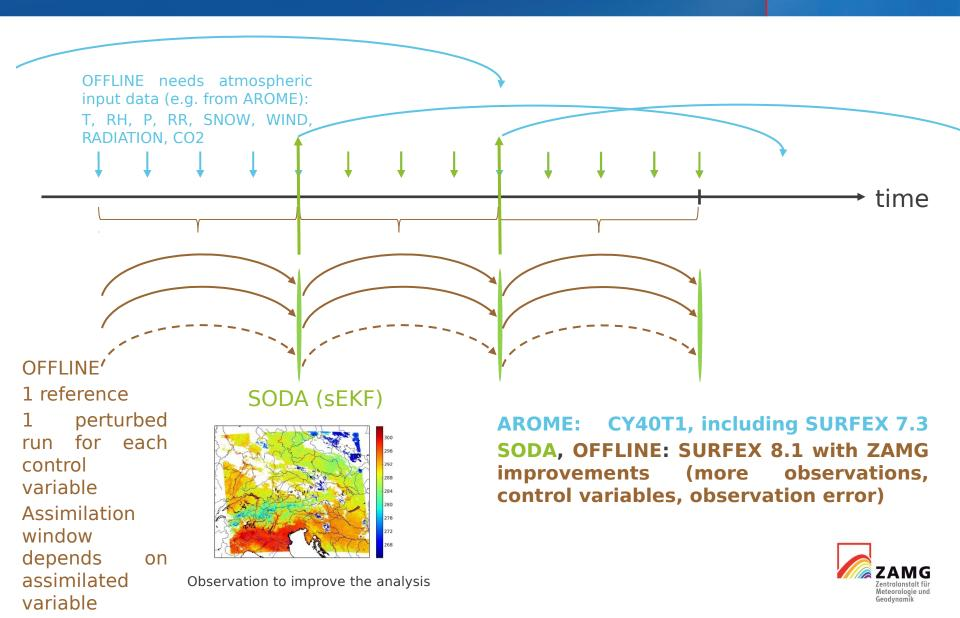












Data assimilation experiments

- Land surface temperature: COUPLED
- Soil moisture: COUPLED STAND-ALONE
- T2M: STAND-ALONE
- LAI: COUPLED



Land surface temperature assimilation

SURFEX: 8.1, sEKF assimilation + TS as OBS, TG3-8 as CTRL

atm. MODEL: AROME CY40T1 + SURFEX 7.3 2.5km grid, 90 layers

COUPLED version

DATA: combined LST measurements from Sentinel-3 and MSG spatial resolution: 1km; temporal resolution: 15 minutes

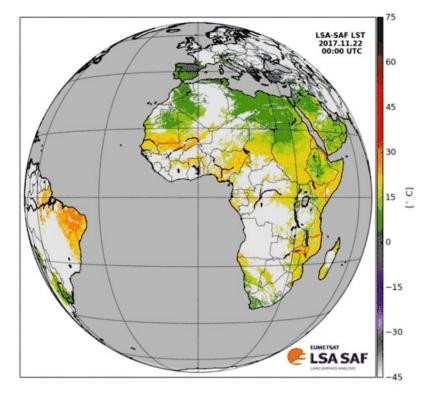
Work has been funded to a large part by FFG-project ASTRID (project number 853992).





LandSAF LSA-001

ESA S-3 SLSTR LST



300 296 292 288 284 284 280 276 272 268

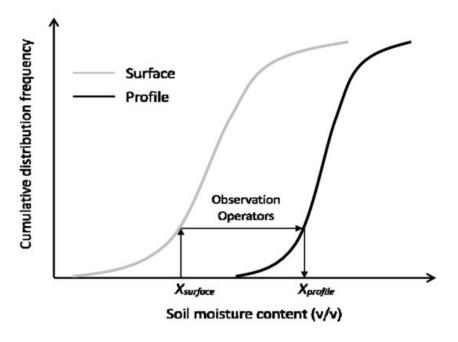
Fig. 1: Level-2 LST product for S3A on 20190705, 19.30UTC after applying quality flags. Obviously, some clouds are not masked completely, remaining as cold spots in the LST field. ____



https://landsaf.ipma.pt/en/products/land-surface-temperature/lst/

CDF matching

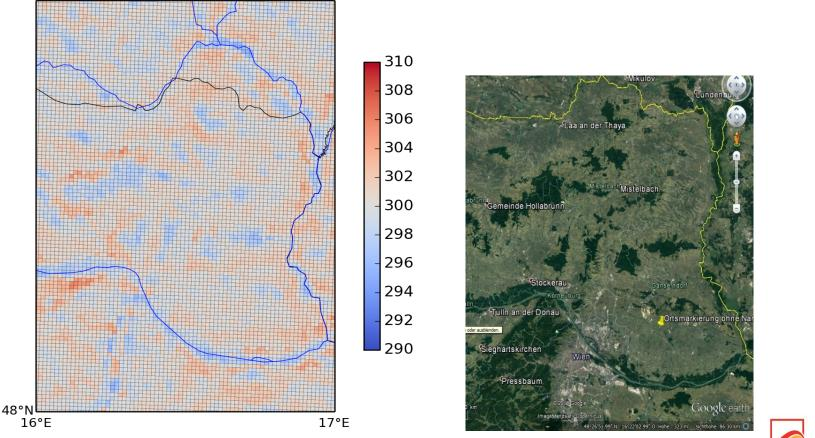
time series of measurements from S3A and MSG for 09/2017-12/2019



Gao et al., 2017; DOI: <u>10.5194/hess-2017-292</u>



An academic example: MSG is "measuring" 300K everywhere and the downscaling algorithm is applied. The ouput is plotted on the left side.



Results from ASTRID, FFG No. 853992



Fig. 6: Weinviertel, Vienna and Wienerwald after the correction (left) and land cover as seen by Google Earth (right).



Validation of MSG-S3A-product against S3B

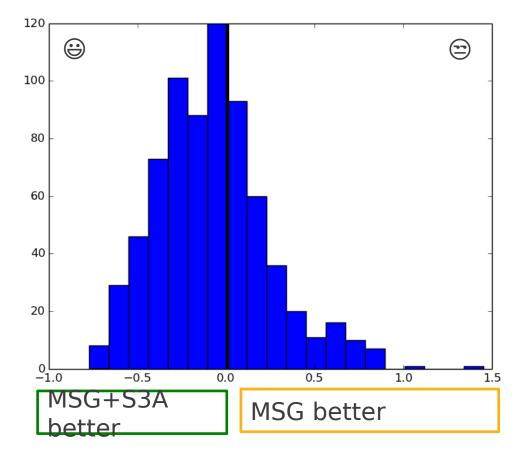


Fig. 14: Histogram for the 720 cases that have been investigating. The x-axis shows the improvement of MS3 vs. MSG compared to S3B in the unit Kelvin. Negative values (mean value over all grid cells) indicate that MS3 is closer to S3B as MSG.

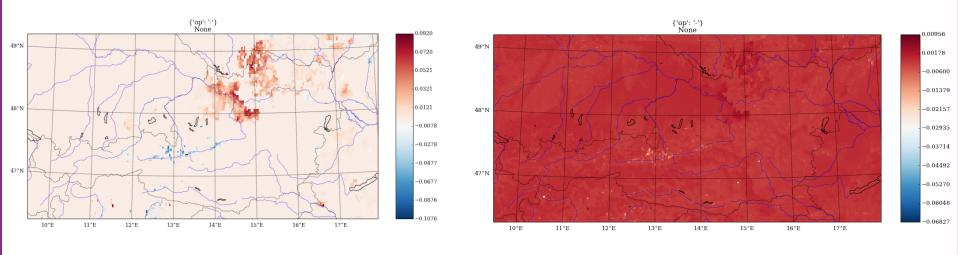
For the hottest 100 cases, MSG+S3A is significantly better than MSG in 80 cases.



Setup of assimilation cycle

AROME provides atmospheric forcing for OFFLINE SODA provides improved soil analysis for AROME

For OBS=TS and CTRL=TG1, the impact is really small



Analysis +0.09 to -0.11K

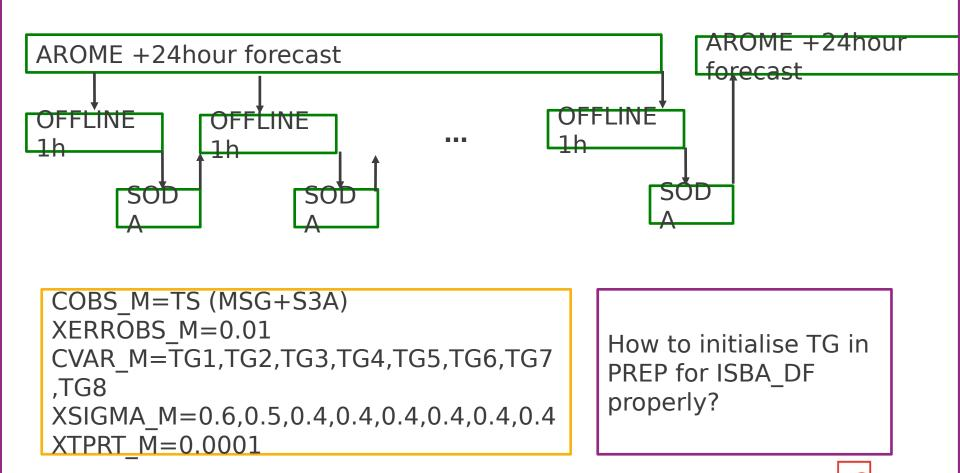
+1h forecast +0.01K to -0.07K



Results from ASTRID, FFG No. 853992

Setup of assimilation cycle

=> Hourly assimilation cycle

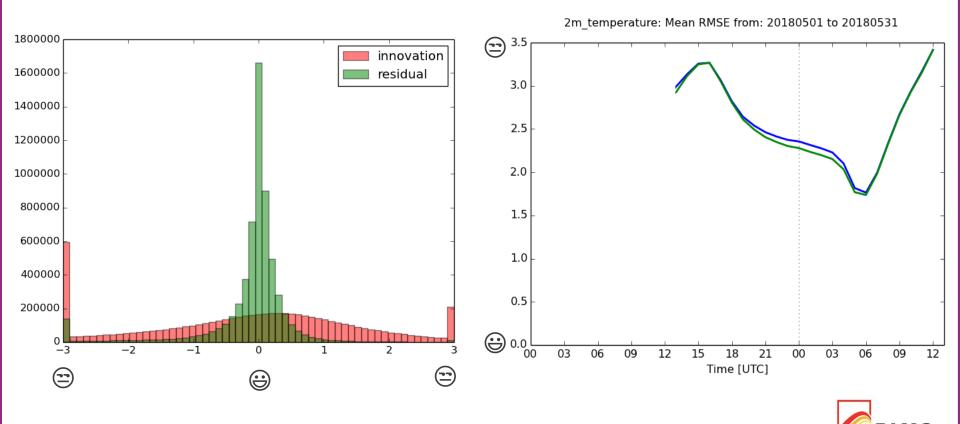




Results



Model analysis before/after data assimilation vs. satellite observations Forecast quality with/without data assimilation, based on station data



Results from ASTRID, FFG No. 853992



SURFEX: 8.1, sEKF assimilation

- + WG3-6 as observation, WG3-8 as CTRL
- + local observations error

atm. MODEL: AROME CY40T1 + SURFEX 7.3 2.5km grid, 90 layers

COUPLED version

DATA: combined superficial soil moisture data from Sentinel-1 and ASCAT spatial resolution: 1km; temporal resolution: 1 day

Work has been funded to a large part by EUMETSAT





Local observation error brings no significant improvement so far Vural et al. 202(0/1) "Assimilation of the SCATSAR-SWI with SURFEX: Impact of local observation errors in Austria", accepted with revisions in MWR

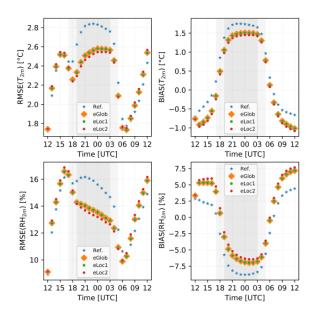


FIG. 6. RMSE (*left*) and bias (*right*) of 2 m temperature (*top*) and 2 m relative humidity (*bottom*) for the reference run (blue stars), *eGlob* (orange squares), *eLoc1* (green dots), and *eLoc2* (red dots). The grey shaded areas indicate the approximate duration of the shortest and longest night in Austria in the investigated period. The graphs represent the average over all weather stations below 600 m.



Soil moisture assimilation

SURFEX: 8.1, sEKF assimilation

- + WG3-6 as observation, WG3-8 as CTRL
- + local observations error

atm. MODEL: AROME CY40T1 + SURFEX 7.3 2.5km grid, 90 layers

STAND-ALONE version

DATA: combined superficial soil moisture data from Sentinel-1 and ASCAT spatial resolution: 1km; temporal resolution: 1 day

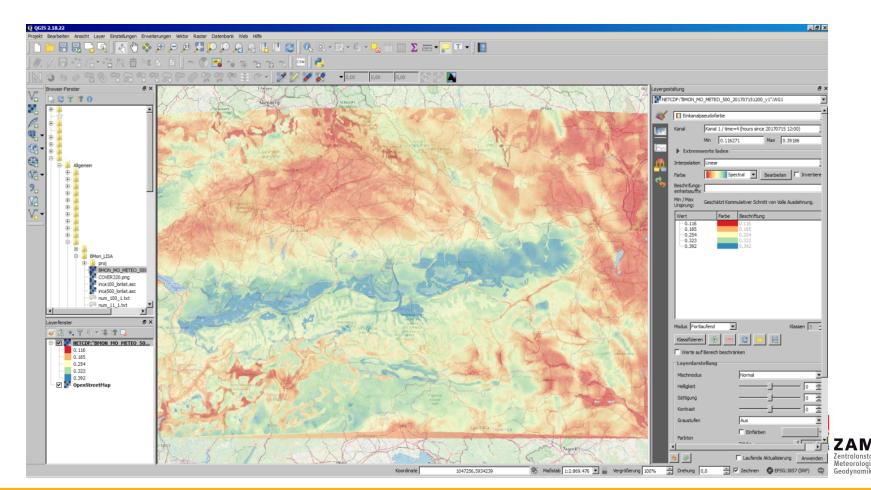
Work has been funded to a large part by FFG-project BMon (project number 872408)



Soil moisture assimilation



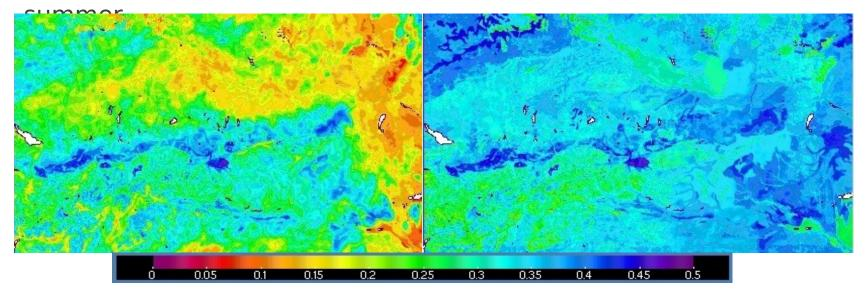
Basic idea: soil model can run with high spatial sampling (500m grid for Austria) as input for hydrological monitoring system AROME forcing interpolated to 500m grid



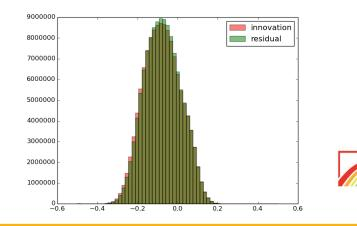
Soil moisture assimilation

and the

Problem: the assimilation run is getting far too moist during



Soil moisture in kg/kg for the upper layer (WG1) on June 1st, 2018 for the reference run v1 (left) and the assimilation run v3 (right), both with AROME forcing.



LAI assimilation



SURFEX: 8.1, sEKF assimilation + local observation error

atm. MODEL: AROME CY43T2 + SURFEX 8.0 2.5km grid, 90 layers

COUPLED version

DATA: Sentinel-2 based LAI for Austria (provided by BOKU) spatial resolution: 10m; temporal resolution: ~5 days

Work is funded to a large part by FFG-project LAETITIA (project number 878882)



LAI assimilation



0.5

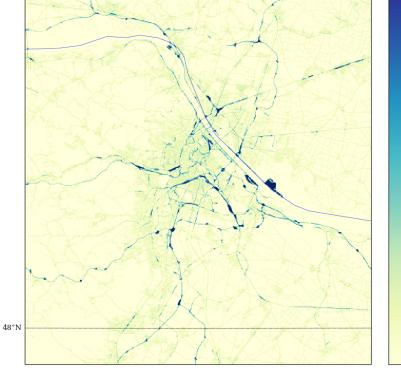
0.4

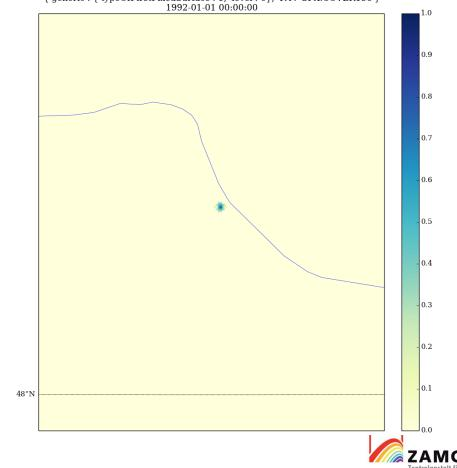
0.3

0.2

0.1

0.0





Zentralanstalt für Meteorologie und Geodynamik

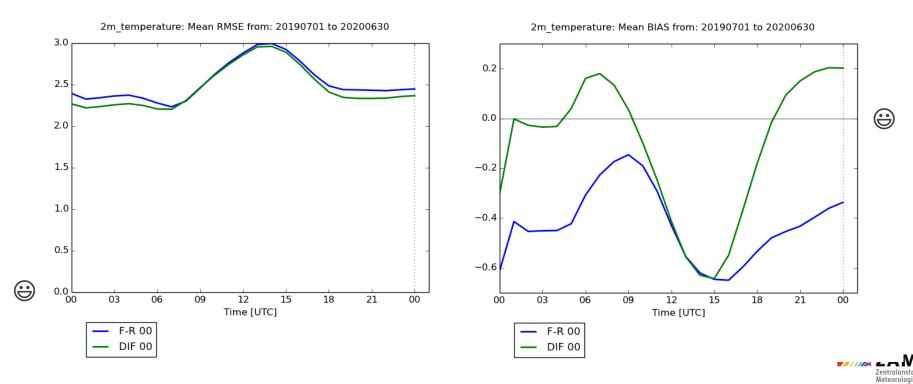
Further topics



Comparison of force-restore and diffusion soil scheme in CY43T2:

Needed to implement sEKF in operational mode

- No data assimilation at all, just basic AROME for 07/2018 06/2020
- validated against Austrian TAWES stations
- 3-L snow scheme is problematic







Thank you for your attention!

stefan.schneider@zamg.ac.at

