SEKF Surface data assimilation experiments with cy40 AROME-SURFEX model

Helga Tóth and Balázs Szintai toth.h@met.hu





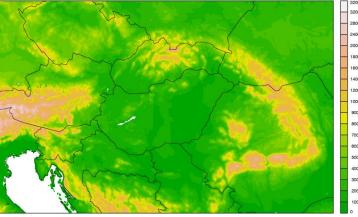
DAWD, 2020. 09. 14-16

Motivation

- Operational surface assimilation, CANARI OI-MAIN is very fast, but a lot of times inaccurate
- OMSZ strategy: use more reliable surface assim. (e.g. (S)EKF)
- Cy40t1 SODA was implemented but not tested
- Past: Surfex offline run (stand-alone versions 6.0 and 7.3) and (S)EKF assimilation of satellite data (SWI and LAI) were used in GEOLAND2 and IMAGINES project
- Experiences with VARASSIM code (similar to SODA) and ISBA-A-gs (prognostic LAI)
- Last half year: Development of SEKF scripts and SMS environment, performing 2 case studies

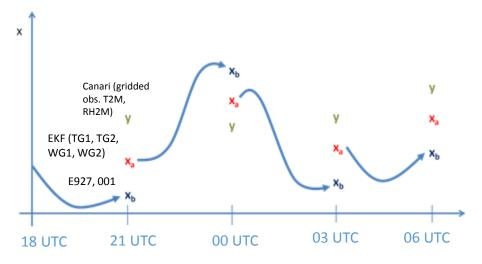


- Operational Arome-Hungary: 2.5 x 2.5 km horizontal resolution, 490 x 310 points, 60 vertical levels, cy40t1 with Surfex V7.3
- Data assimilation:
 - Assim window: 3 h
 - □ *3D-VAR* (Synop, Temp, Amdar, GNSS ZTD, Slovenian Mode-S)
 - □ Surface analysis: *OI-MAIN*



- Experimental setup: AROME + 3D-VAR+ SEKF
- SEKF: CANARI gridded observation T2M and RH2M used => produce surface analysis (TG1, TG2, WG1 and WG2)
 - Forcings: inline fullpos from 9 m
 - Surfex: 4 tiles, 1 patch
 - > ISBA: 3 layers, Canopy
 - > B matrix: fixed



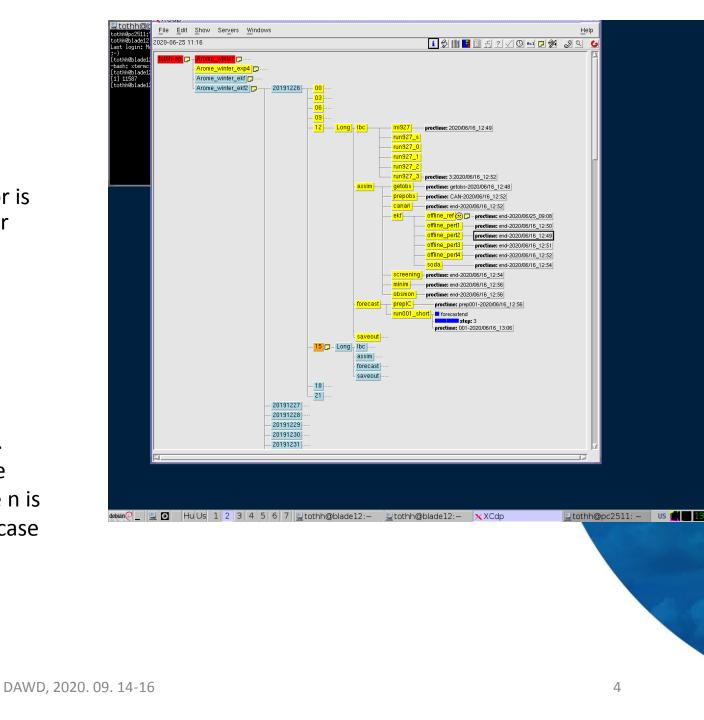


- $x_a = x_b + K (y \mathcal{H} x_b)$
- where $\mathbf{K} = \mathbf{B}\mathbf{H}^{T}(\mathbf{H}\mathbf{B}\mathbf{H}^{T} + \mathbf{R})$
- **H** is linearized because the nonlinear operator is linearized around the background field (Taylor series):

•	H =	<i>∂</i> T2 <i>M</i>	$\partial T2M$	$\partial T2M$	$\partial T 2 M$
		$\partial TG1$	∂TG2		∂WG2
		$\partial HU2M$	∂HU2M	∂HU2M	∂HU2M
		$\partial TG1$	$\partial TG2$	$\partial WG1$	$\partial WG2$

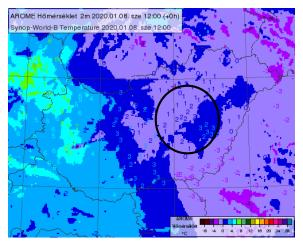
H members of the so-called. Jacobian elements. Generating the members in practice: we run the SURFEX model from t-1 to t0 n + 1 times, where n is the number of control variables. That is, in this case 5 times (4 controls + reference)



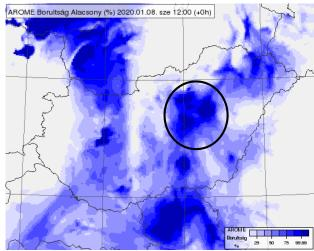


1. Case study: 8th January, 2020 12 UTC run

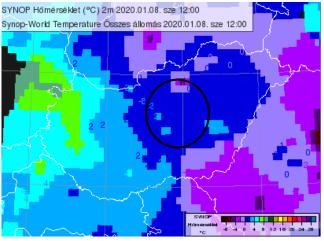
OPER analysis T2M



OPER analysis low level cloudiness



SYNOP



MSG Fog



False low level cloudiness analysis => bad (colder) T2M anal. and forecast

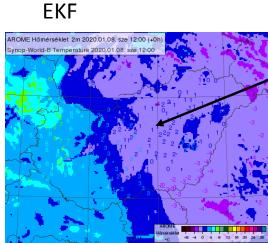
The surface is probably **too** wet!



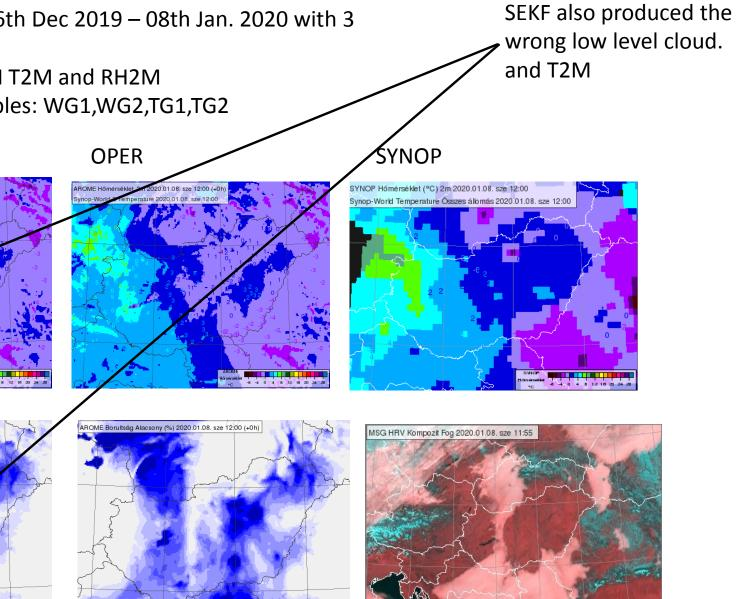
SEKF exp.: spinup from 26th Dec. 2019

- Assim run: 26th Dec 2019 08th Jan. 2020 with 3 • hours cycle
- Obs.: CANARI T2M and RH2M •

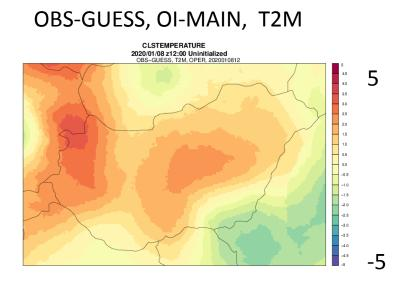
Control variables: WG1,WG2,TG1,TG2 •



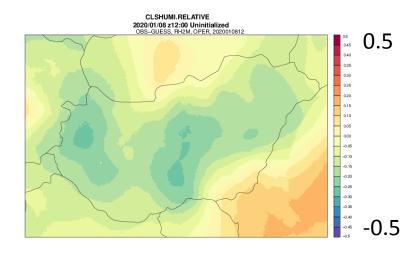
AROME Borultság Alacsony (%) 2020.01.08. sze 12:00 (+0h)



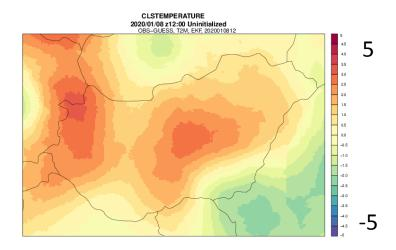
6



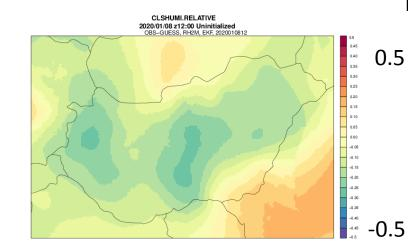
OBS-GUESS, OI-MAIN, RH2M



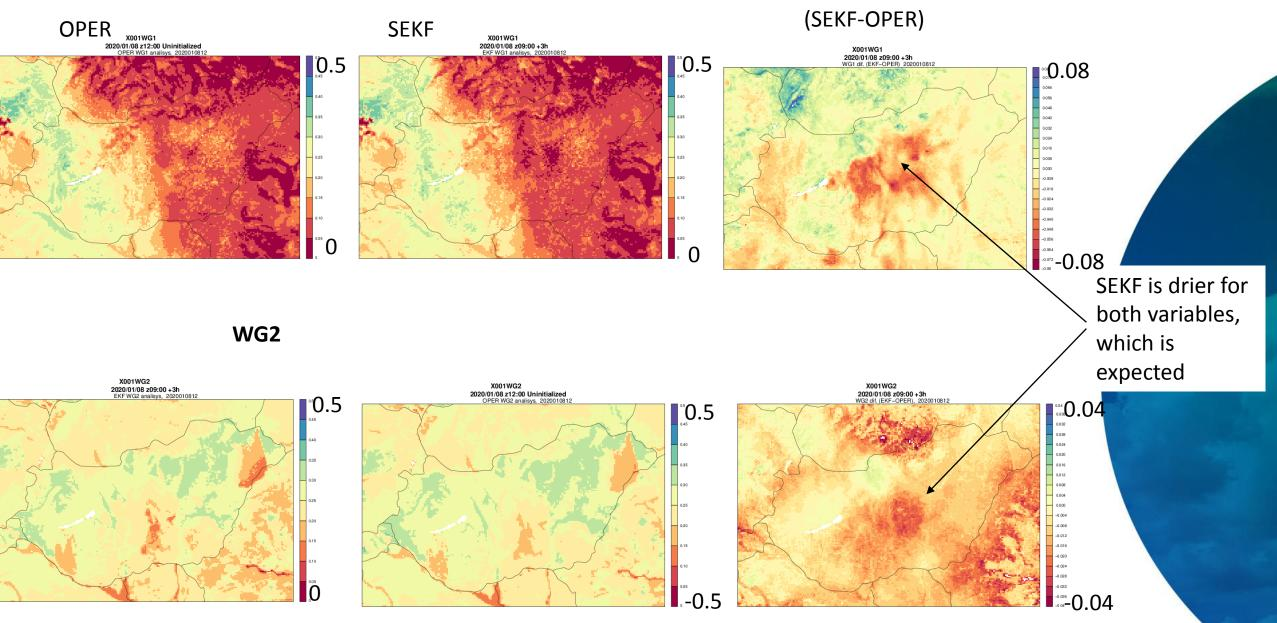
OBS-GUESS, SEKF, T2M



OBS-GUESS, SEKF, RH2M

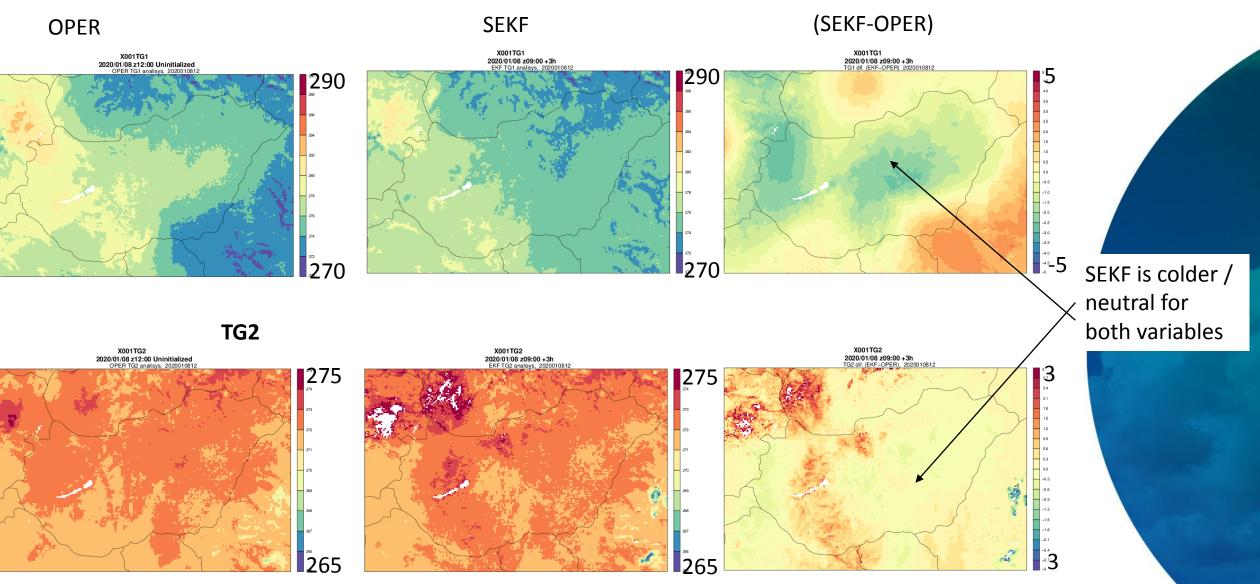


Similar obs-guess pattern appeared in both experiments. WG1





TG1

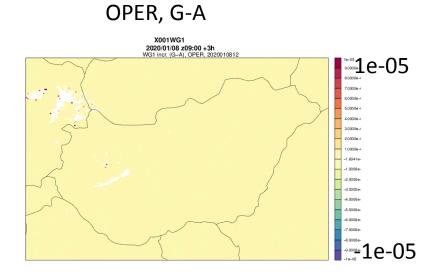


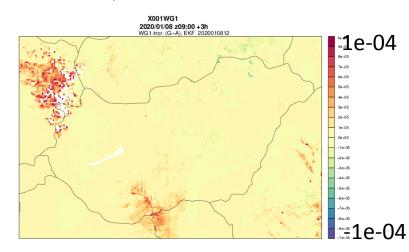


Analysis increments

WG1

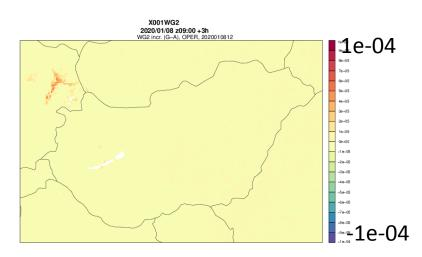
SEKF, G-A

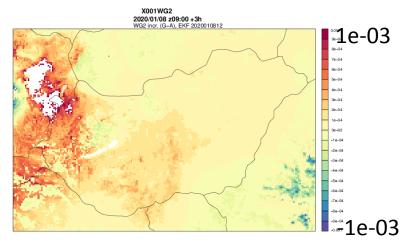




No increments of WG1 and WG2 for OI-MAIN, small increments for SEKF

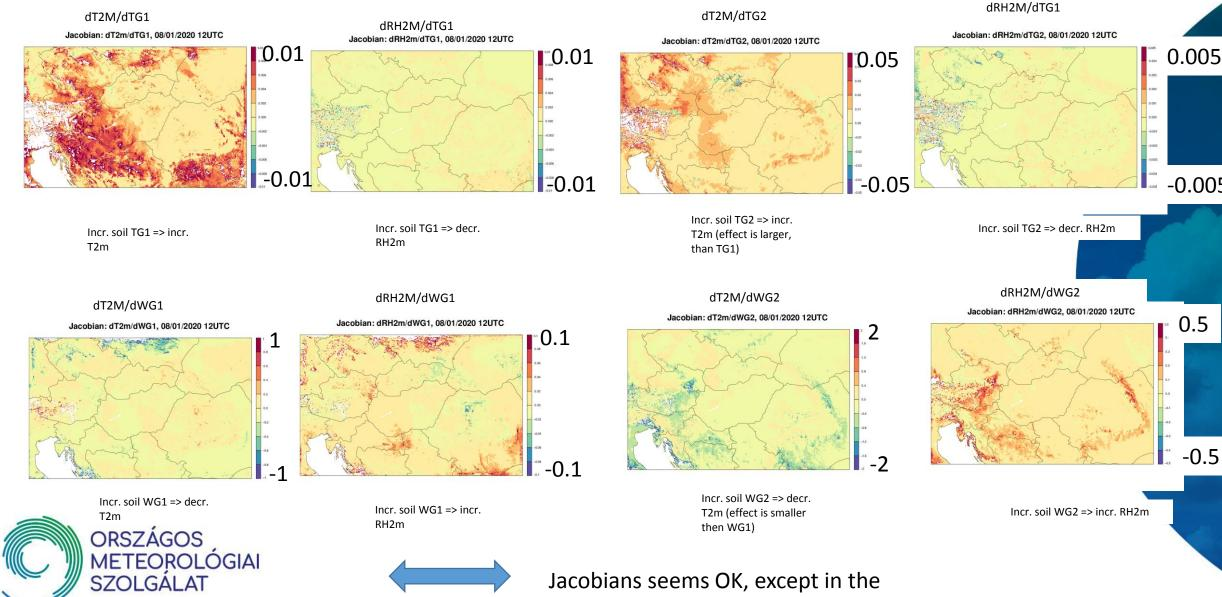
WG2





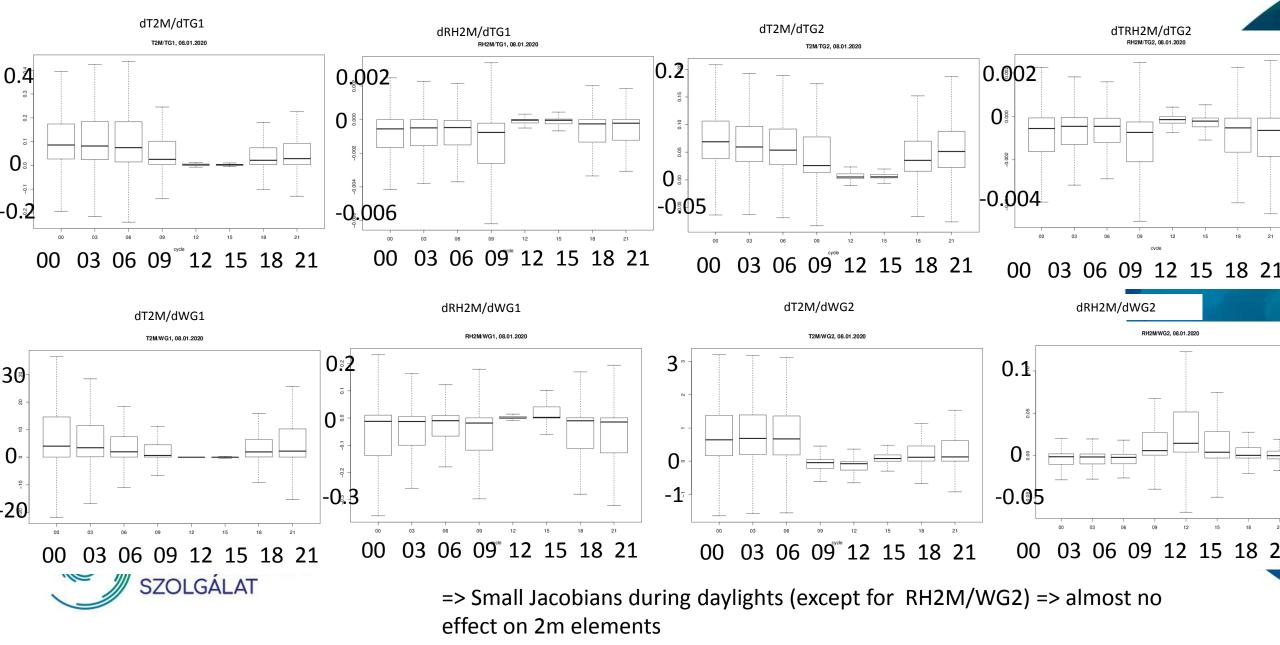


Jacobian elements



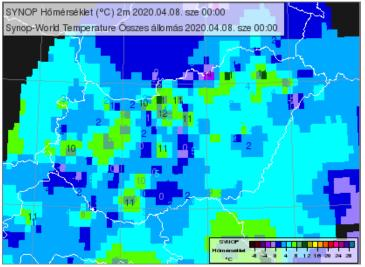
mountain regions (very noisy)

Jacobian box-plots for 08.01.2020 (all points in the whole domain)




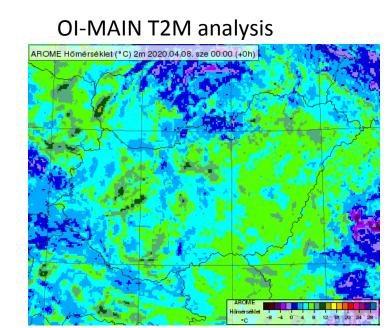
Case study: 8th April, 2020 00 UTC run (long-life AC) (spinup from 26th Marc. 2020)

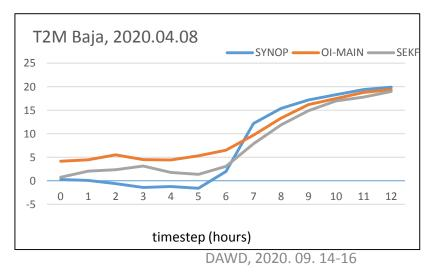
SYNOP T2M



SEKF T2M





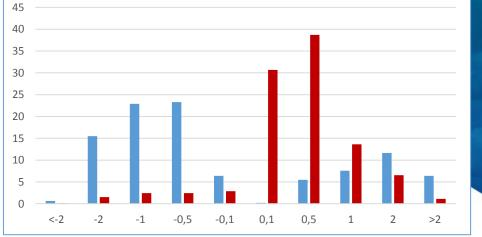


Typical AROME problem: TMIN is usually overestimated and TMAX is underestimated in these kinds of anticyclonic cases

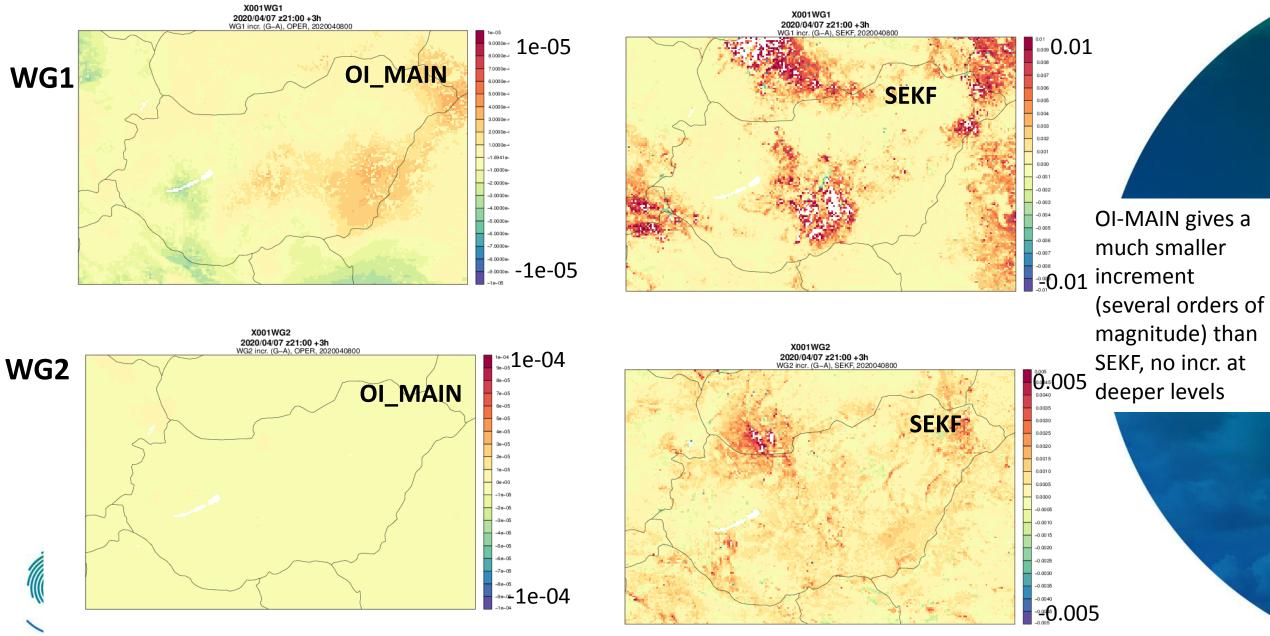


Distribution of T2M OBS-GUESS, OBS-ANAL values for 2020.04.08 00UTC

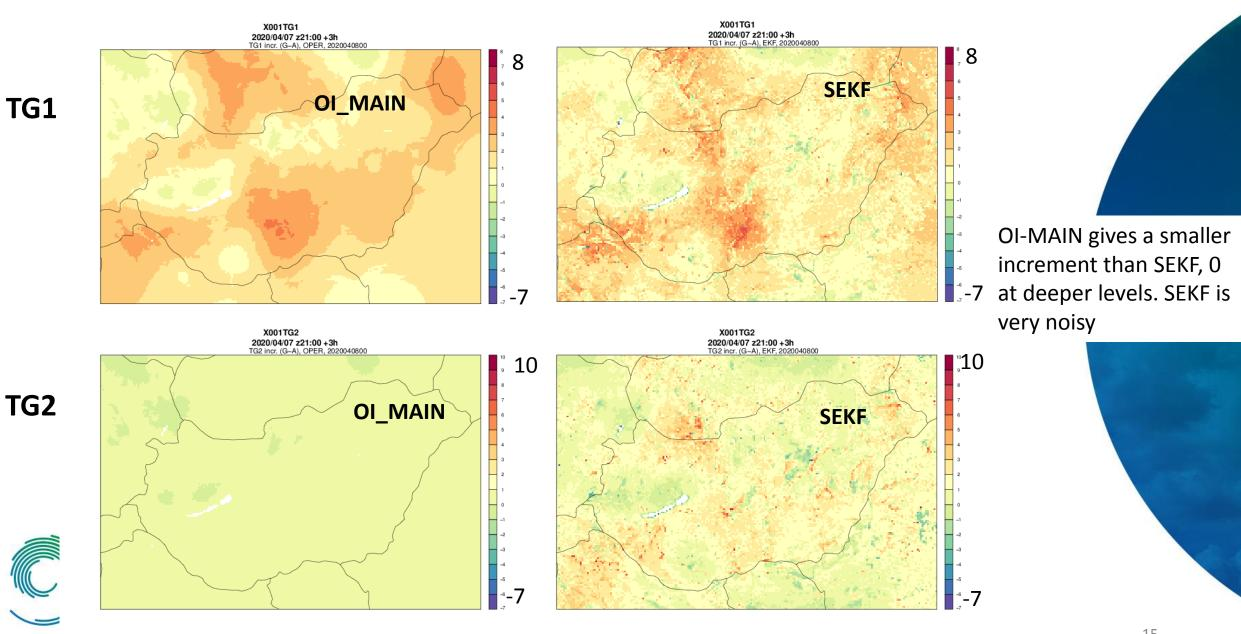
%

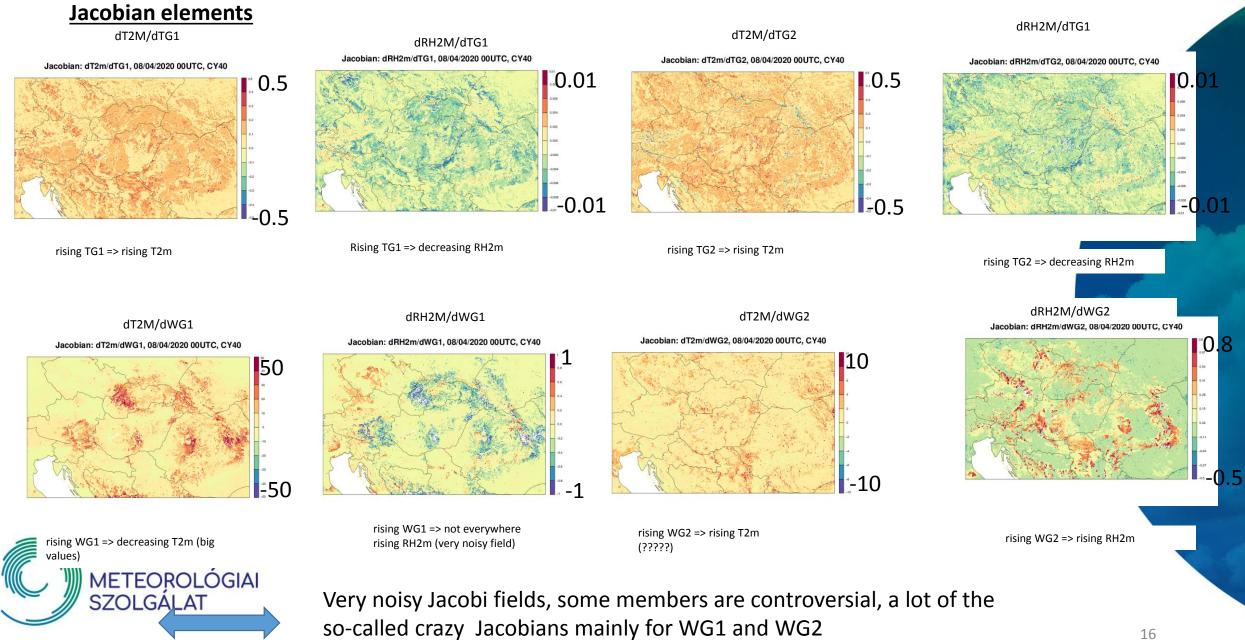


Analysis increments

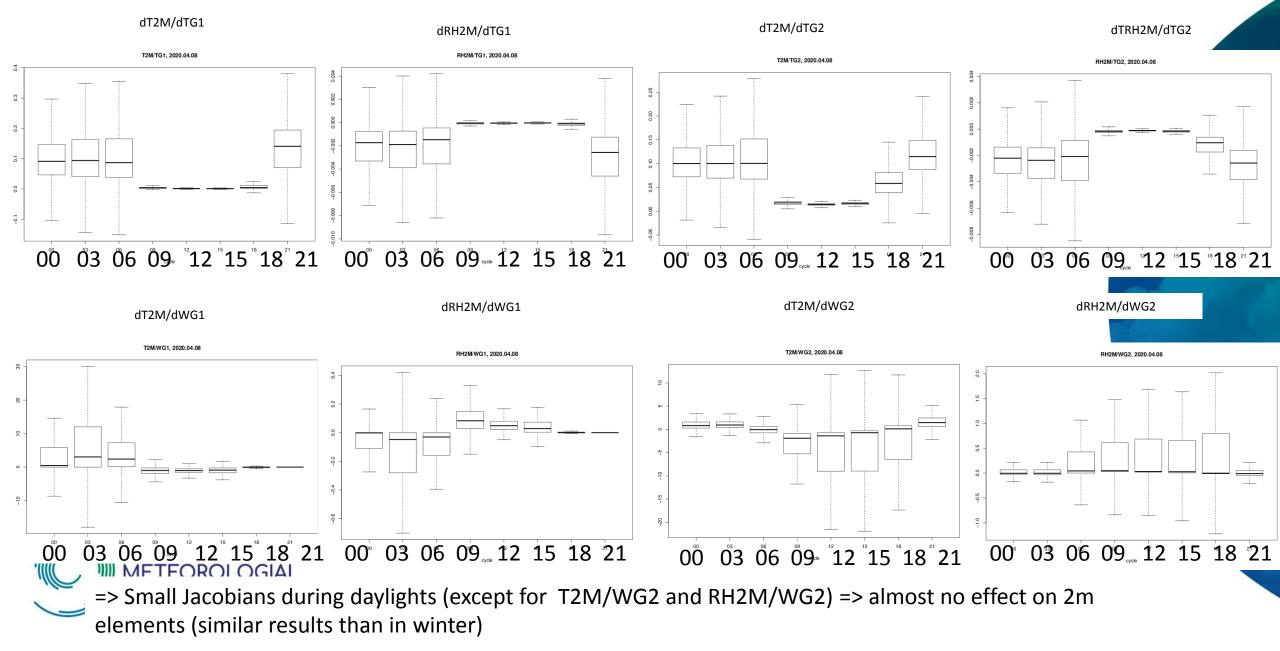


Analysis increments





Jacobian box-plots for 08.04.2020 (all points in the whole domain)



Future plans

Near future:

- cy43t2 AROME+Surfex (8.0) implementation, SODA validation
- Comparison with cy40t1 (winter and summer cases)
- Investigations of Jacobians in cy43 (linearity check, examining the negative/positive perturbation of Surfex runs, test with different perturbations (TPRT_M), B (XSIGMA_M) and R (YERROBS) constants)
- Introduction of SEKF into operational practice

Later:

- Testing of DIF-soil scheme with more layers, more control variables
- Using of Satellite observations (e.g. soil moisture)

